

Forest Hills Improvement Initiative Area Demographic Maps

Presented at Community Meetings

July 18, 2007



Thomas M. Menino,
Mayor

For additional information, contact:

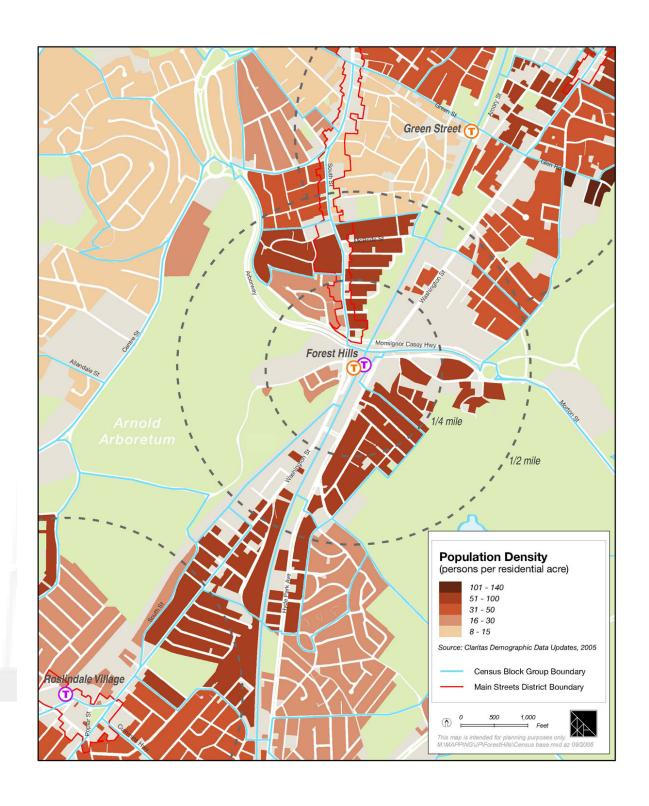
John Dalzell, AIA, LEED-AP Senior Architect Boston Redevelopment Authority One City Hall Square Boston, MA 02201 617 / 918-4334

John.Dalzell.BRA@cityofboston.gov


POPULATION DENSITY

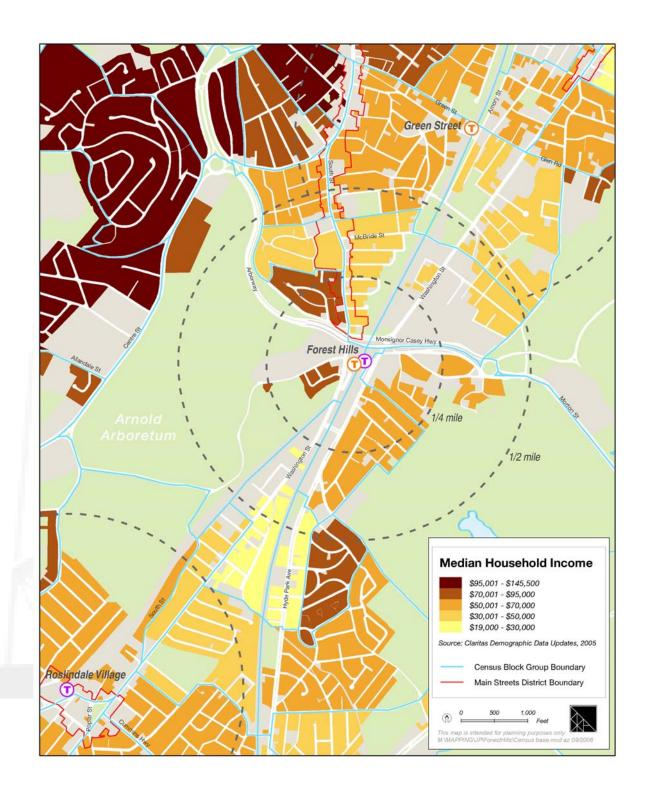
Persons per residential acre






MEDIAN HOUSEHOLD INCOME

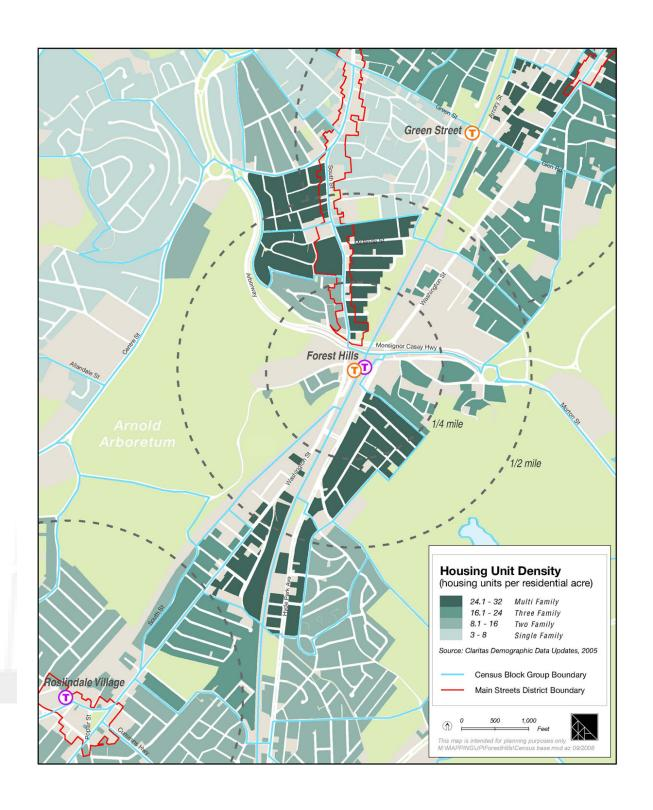




HOUSING DENSITY


Housing units per residential acre

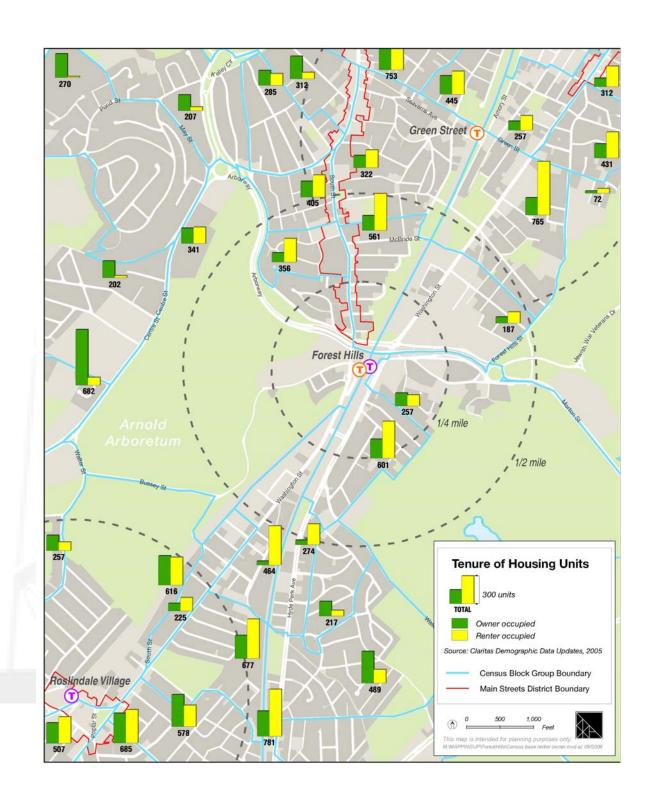




TENURE OF HOUSING UNITS


Homes owner or renter occupied

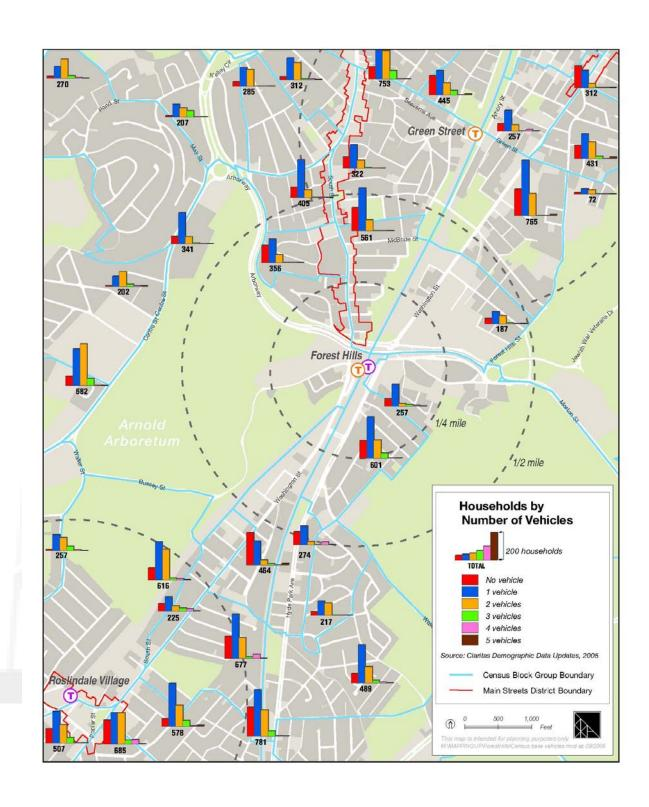




NUMBER OF VEHICLES PER HOUSHOLD


Groupings are by Census Track with households counted according to # of vehicles owned

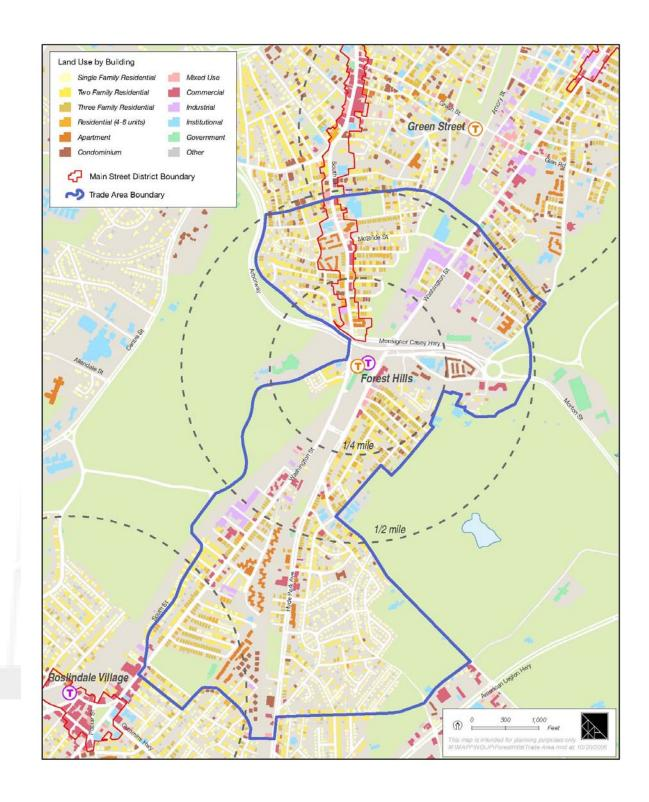




TRADE AREA


Estimated area from which FH businesses attract customers

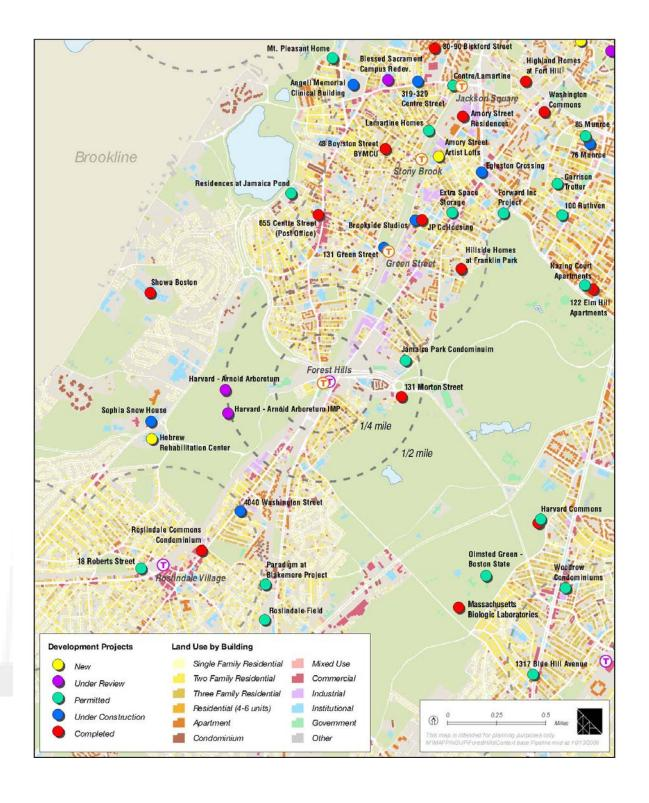




AREA PROJECTS

Active projects in planning or permitting





LAND USE BY BUILDING



