Article 80 Small Project Review Application

110 Savin Hill Avenue Mixed Use Development

110 Savin Hill Avenue Dorchester, MA 02125

102-110 Savin Hill Avenue, **LLC** RODE Architects, Inc.







June 20, 2017

Brian Golden, Director Boston Planning and Development Agency One City Hall Square (9th Floor) Boston, MA 02201

RE: <u>110 Savin Hill Avenue, Dorchester, MA</u> Article 80E, Small Project Review Application

Dear Director Golden:

On behalf of 102-110 Savin Hill Avenue, LLC, I am pleased to submit this letter as Notice of our Small Project Review Application submission under Article 80E of the Boston Zoning Code.

The proposed development is located at 110 Savin Hill Avenue, 10 Sydney Street and 14 Sydney Street in the Savin Hill Neighborhood of Dorchester. The three (3) parcels total approximately 12,778 square feet (the "Project Site"). The Project Site sits on the corner of historic Savin Hill Avenue and the corner of Sydney Street, just steps away from the Savin Hill MBTA Station. Currently, the three (3) parcel site contains a boarded up retail building, and four (4) units of housing in two separate structures.

The proposed development calls for the razing of three structures, and the creation of an attractive and energy efficient three (3) story commercial building, and a striking three (3) story residential building consisting of nine (9) units with 13 parking spaces. This development will enliven and visually enhance the look and feel of this prominent intersection in Savin Hill, an area to which the Savin Hill MBTA Station provides a constant flow of pedestrians, causing this node to become a point of connection for the residents of Savin Hill during their daily commute.

The development team will be led by partner and project manager James Baker. Mr. Baker will lead a team of professional architects, engineers, contractors, and consultants with years of experience in the development of residential and commercial projects. Prior to the submission of this application, the development team has conducted extensive community outreach, with abutting property owners, neighborhood groups, and area businesses. The design depicted in the attached application reflects the invaluable input received during that outreach. In addition, there have been preliminary design meetings with BPDA staff members and associated city agencies.

We intend to pursue the Article 80E Small Project Review Process for this Proposed Project and we look forward to continuing our strong working relationship with the BPDA, the community, and the elected officials in the months ahead.

Very truly yours,

John A. Pulgini

CC: John Campbell, Project Manager, B.P.D.A

David Cotter, Mayor's Office of Neighborhood Services

Frank Baker, District City Councilor

Annissa Essaibi George, Boston City Councilor

Linda Dorcena-Forry, State Senator

Dan Hunt, State Representative

Contents

Proposed Project Overview	07
Proposed Project	09 10 11 12 13
Neighborhood and Project Location	
Development Context	
Urban Design Context	
Proposed Project Benefits	
Zoning Analysis	14
Inclusionary Development Policy (IDP)	15
Project Team	16
Development Proposal	
Assessor's Zoning Map - Parcel 1	18
Assessor's Zoning Map - Parcel 2	19
Assessor's Zoning Map - Parcel 3	20
Site Aerial Perspective	21
Site Plan	21
Surrounding Urban Context	22
Basement Plan	24
Ground Level Plan	25
Second Level Plan	26
Third Level Plan	27
Fourth Level Plan	28
Savin Hill Avenue Elevation	29
Sydney Street Elevation	29
Residential Parking Lot Side Elevation	30
Cristo Rey Elevation	30
Savin Hill Avenue Perspective	31
Corner of Savin Hill Ave and Sydney St Perspective	32
Cristo Rey Perspective	33
Sydney Street Perspective	34

Proposed Project Overview

Project Name: 110 Savin Hill Avenue

Project Address: 110 Savin Hill Avenue, Dorchester, 02125

Project Description: Demolition of three (3) existing structures on three separate tax lots (i)

a one-story commercial building (Parcel ID# 1302687000); (ii) a three-family residential building (Parcel ID# 1302686000); and (iii) a single family home (Parcel ID#1302685000) followed by the construction of a three story commercial building to include approximately 14,182 gross square feet of commercial retail, and a three story with mezzanine residential building including one (1) adaptable dwelling unit, below eight (8) residential units, supported by thirteen (13) onsite vehicular parking

spaces and five (5) spaces dedicated for bicycles.

Lot/Site Area: 12,778 square feet

No.of Dwelling Units: 9 Units

(1 Adaptive Unit at grade, 6 two bedroom, and 2 three bedroom)

Floor Area: COMMERCIAL

Basement 3,608 square feet
Ground Level 4,373 square feet
Second Level 3,646 square feet
Third Level 2,255 square feet

Total Floor Area 14,182 square feet, Gross

FAR Square Feet 10.574 square feet

RESIDENTIAL

Ground Level 910 square feet
Second Level 5,050 square feet
Third Level & Headhouse 7,450 square feet

Total Floor Area 13,775 square feet, Gross

FAR Square Feet 13,410 square feet

BUILDING TOTALS

Total Building 23,957square feet FAR Square Feet 23,984 square feet Lot Area 12,778 square feet

FAR 1.88 Parking Spaces 15

Proposed Project Overview

Unit Configurations: RESIDENTIAL

One Bedroom 1 adaptable unit

Two Bedroom6Three Bedroom2Height43-0'Stories3.5

Zoning District:

ARTICLE 65, DORCHESTER NEIGHTBORHOOD DISTRICT

- 110 Savin Hill Ave Local Convenience | Restricted Parking
- 10 Sydney Street 2F-4000 | Restricted Parking
- 14 Sydney Street 2F-4000 | Restricted Parking

VARIANCES:

Preliminary analysis outlines the following relief (i) Height (ii) FAR (iii) Use (iv) Front, Side, Rear Setbacks (v) Off-Street Parking

Proposed Project

The site is located at 110 Savin Hill Avenue, 10 Sydney Street and 14 Sydney Street in the Savin Hill neighborhood of Dorchester, on three (3) parcels of land, parcel ID# 1302687000), parcel ID# 1302686000, and parcel ID#1302685000, totaling approximately 12,778 square feet (the "Project Site"). The Project Site sits on the corner of historic Savin Hill Avenue and the corner of Sydney Street, just steps away from the Savin Hill MBTA Red Line Station which provides direct connections south to Braintree, Quincy and Mattapan, plus access to the urban core at Downtown Crossing, South Station and beyond to Cambridge. Currently the three parcel site contains a boarded-up retail use and four units of housing in two separate structures.

The proposed development calls for razing the three (3) structures, and creating a new, attractive and energy efficient, commercial and residential building that will enliven and visually enhance the look and feel of this prominent intersection in Savin Hill. The proposed development will consist of a three-story commercial building containing 14,182 gross square feet of space fronting on Savin Hill Avenue and a three story with mezzanine residential building with 13,775 of gross square feet fronting on Sydney Street, containing, nine (9) dwelling units and thirteen (13) parking spaces. The nine (9) dwelling units will consist of one (1) one-bedroom adaptable dwelling unit, six (6) two-bedroom units and two (2) three-bedroom units. All parking is located at grade and concealed within the footprint of the building. Access and egress to the internal vehicle and bicycle parking spaces will be from the existing centralized curb-cut located on Sydney Street (collectively, the "Proposed Project").

The Neighborhood and Project Location

The Proposed Project is located at an important retail node of Savin Hill Avenue at the corner of Sydney Street in the Dorchester Neighborhood of Boston. The Proposed Project is located to the west of the Southeast Expressway and the Savin Hill MBTA's Red Line Station, and a four (4) blocks east of Dorchester Avenue within walking distance of everything of the following:

A.	Savin Hill MBTA (Red Line)	200 Feet
B.	McConnell Park	5 minutes
C.	Savin Hill Park	7 minutes
D.	Savin Hill Beach	7 minutes
E.	The Harborwalk	13 minutes
F.	The James Blake House	15 minutes
G.	Joe Moakley Park and Carson Beach	19 minutes

The Proposed Project is extremely well served by public transportation using the Massachusetts Bay Transportation Authority ("MBTA") system. As noted above the Savin Hill Red Line Station is 200 feet and the MBTA #18, Bus route on Dorchester Avenue connecting to the Andrews Station transportation hub (additional bus routes and Red Line).

Development Context

The Proposed Project will contain nine (9) residential units of housing. The one bedroom adaptable dwelling unit consists of approximately 770 square feet of floor area, Gross; six (6) two bedroom units average approximately 1,416 square feet of floor area, Gross; and three-bedroom units, average 1,816 square feet of floor area, Gross.

Per Map 5A-5E Dorchester Neighborhood District, the Proposed Project is located within two zoning subdistricts (i) the Two Family Residential Subdistrict"2F-4000", Restricted Parking Overlay and (ii) Local Convenience Subdistrict "LC", Restricted Parking Overlay. Based on the attached schematic designs the Proposed Project will be seeking relief from the City of Boston's Zoning Board of Appeals.

Urban Design Context

CORNER STORE

The proposed project would consist of a new three story building. The below-grade floor will contain 3,608 square feet of storage and utility space, intending to accommodate the needs of both building's tenants. The first floor will contain 3,555 square feet of commercial/retail restaurant space (for tenant #1) intended to accommodate a use or uses serving the local community, additionally the first floor will contain a dedicated back of house/loading zone. There will also be a 345 square foot lobby/stair area on street level serving tenant #2. The second and third levels will contain 3,646 square feet and 2,555 square feet, respectively, of commercial/retail restaurant space for tenant #2.

The building's massing is derived from a creative reassessment of it's site context and urban conditions. It is important to note that this intersection is a node of activity within a dense residential neighborhood. The Savin Hill T-station provides a constant flow of pedestrians, so this node becomes a point of connection for residents in their daily commute. The buildings three story alignment reflects the neighboring school, which has had a significant presence in the village. The buildings first story is setback to gesture the one story commercial buildings across Savin Hill Avenue, while the entry is carved out to provide corner relief at the corner. The remaining two story setbacks provide a clear identity along Savin Hill Avenue, relating directly to its neighboring buildings in scale, sizing, and materiality. Both the form and materials support the notion that this development bridges between past, present, and future.

The building skin will be a composition of clapboards, wood tone composite panels, glass fenestration and metal accenting. Windows will be a combination of operable and fixed.

RESIDENTIAL BUILDING

The proposed project would consist of a new three story (plus mezzanine) building. The first floor will contain 1 residential unit, parking for 13 cars, 140 square foot lobby and 365 square feet of utility space. Floors two through four, will contain 8 residential units, bringing the total number of units to 9.

The building's massing is derived from a creative reassessment of its site context and urban conditions. The residential entry serves to subdivide the building form, while the setbacks gesture to the adjacent building heights. The use of masonry provides a strong identity, relating directly to materials on buildings within the Savin village. With the addition of metal panels, the design possesses a rich material palette that relates to its immediate context and serves as a compelling precedent for the area's future development.

Proposed Project Benefits

A. NEW HOUSING UNITS:

including a adaptable dwelling unit at the ground level complementing the other retail and restaurant uses in the district and feeding off the adjacent public transportation options. These units will be attractive to those seeking the diverse neighborhood within the urban context of Boston. Additional housing is a priority in the city and the Proponent seeks to modestly fill this need with a project that creates a new identity for this active district.

B. SITE ENRICHMENT:

the Proposed Project will transform the current use into a new mixed-use development, enlivening the retail uses all along Savin Hill and Dorchester Avenue and adding to the overall fabric of the district.

C. ENLIVENED EDGE:

the Proposed Project will enliven the corner of Savin Hill Avenue and Sydney Street with a new edge of attractive architecture

D. JOB CREATION & TAXES:

the Proposed Project will be a job creator during construction and at occupancy. In addition to jobs, the Proposed Project will be increasing the city's tax base with the inclusion of nine (9) units of housing and 9,300 square feet of commercial ground floor retail uses.

E. TOTAL DEVELOPMENT COST:

3 million (\$3,000,000)

Zoning Analysis

NEW CONSTRUCTION:

- 9 Residential Units
- 9,300sf Commercial Use
- 15 Parking Spaces

ZONING DISTRICT:

- Local Convenience Subdistrict "LC"
- Two Family 2F-4000

LOT AREA:

• 12,778

110 SAVIN HILL AVENUE (PARCEL ID# 1302687000)

- Local Convenience "LC" Restricted Parking Overlay
- FAR = 1.0
- Height = 40'-0"
- Set Backs = 20'-0" Rear Yard (None for Front and Side)

10 SYDNEY STREET (PARCEL ID# 1302686000)

- Two Family Residential District "2F-4000" Restricted Parking Overlay
- FAR = 0.5
- Height = $2 \frac{1}{2}$ stories (35'-0")

14 SYDNEY STREET (PARCEL ID#1302685000)

- Two Family Residential District "2F-4000" Restricted Parking Overlay
- FAR = 0.5
- Height = $2 \frac{1}{2}$ stories (35'-0")

Preliminary analysis outlines the following relief (i) Height (ii) FAR (iii) Use (iv) Front, Side, Rear Setbacks (v) Off-Street Parking

• Floor Area Calculation 23,984/12,778 = 1.88

• Off Street Parking Calculations 9,300 / 2,000 = 4.65 (5) required commercial

1.25 per dwelling unit x 9 units = 11.25 parking spaces (12)

Inclusionary Development Policy (IDP)

The Proposed Project consists of nine (9) dwelling units and as a result does not trigger the requirement to include IDP units of housing.

Project Team

PROPONENT/OWNER:

102-110 Savin Hill Avenue, LLC James M. Baker 866 Dorchester Avenue Dorchester, MA 02125

ARCHITECT:

RODE Architects Inc. Kevin Deabler, AIA 535 Albany Street #405 Boston, MA 02118 (617) 422-0090 kevin@rodearchitects.com

ZONING/PERMITTING

Pulgini and Norton LLP John A. Pulgini, Esq 10 Forbes Road Braintree, MA 02184 (781) 843-2200 JPulgini@pulgininorton.com

Development Proposal

Exhibit A:

Assessor's Zoning Map - Parcel 1 Assessor's Zoning Map - Parcel 2 Assessor's Zoning Map - Parcel 3

Exhibit B:

Site Aerial Perspective Site Plan

Exhibit C:

Surrounding Urban Context

Exhibit D:

Basement Plan
Ground Level Plan
Second Level PlaN
Third Level Plan
Fourth Level Plan
Savin Hill Elevation28
Sydney Street Elevation
Residential Parking Lot Side Elevation
Cristo Rey Elevation
Savin Hill Avenue Perspective

Cristo Rey Perspective

Corner of Savin Hill Ave and Sydney St Perspective

Sydney Street Perspective

Exhibit A

Assessor's Map - Parcel 1

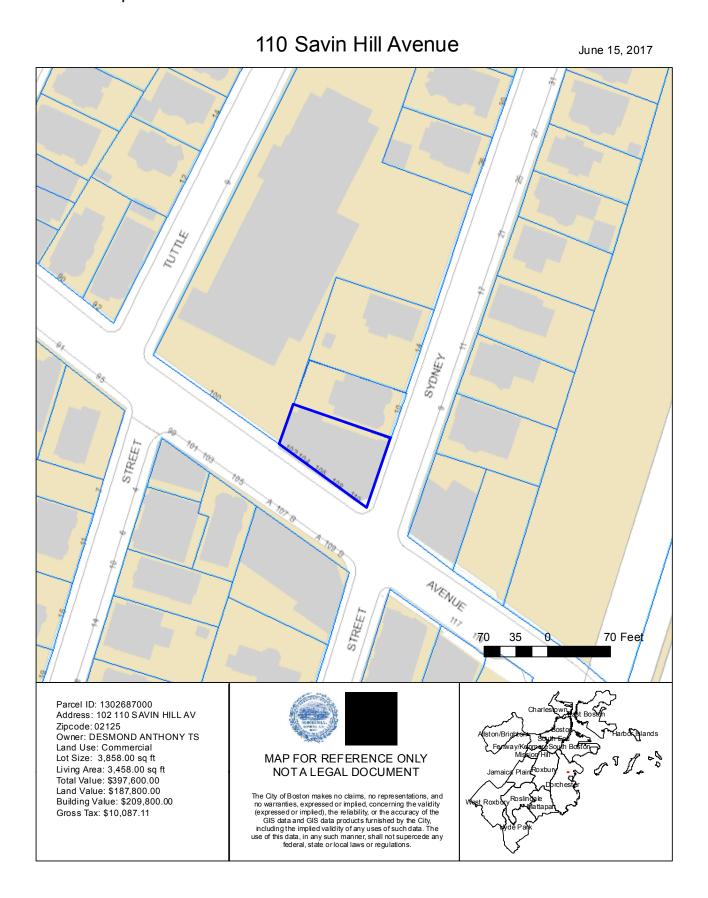


Exhibit A

Assessor's Map - Parcel 2

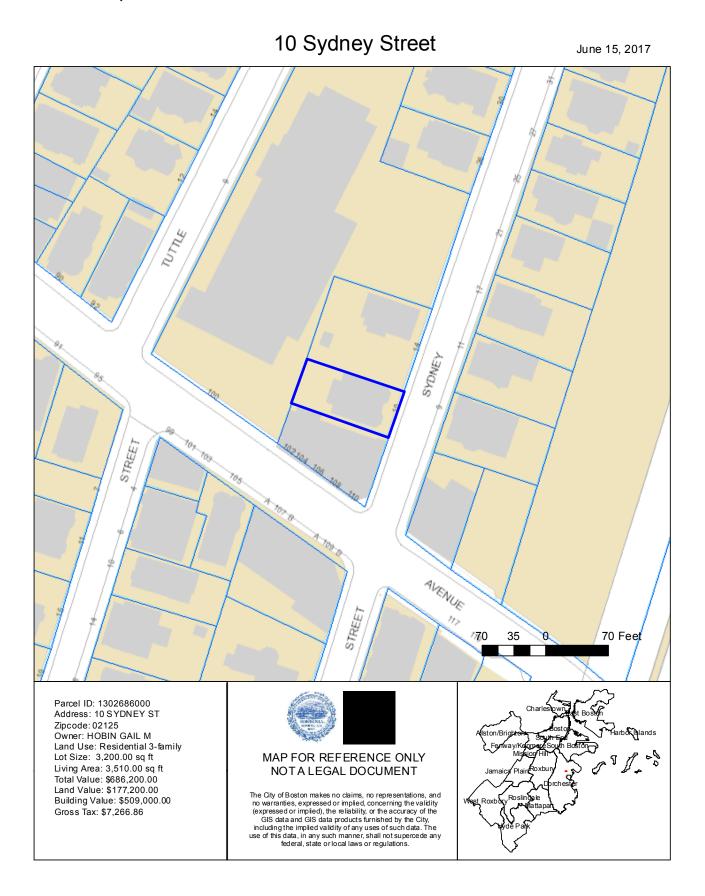


Exhibit A

Assessor's Map - Parcel 3

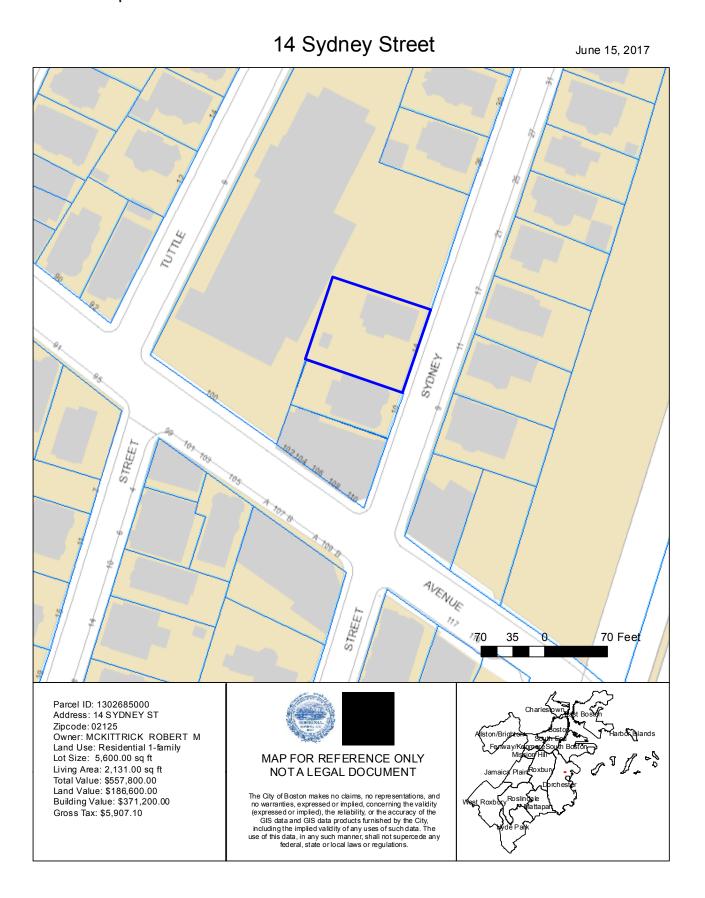


Exhibit B

Site Aerial Perspective Site Plan






Exhibit C

Surrounding Urban Context





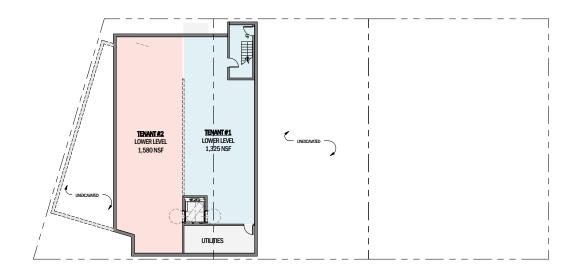
Exhibit C

Surrounding Urban Context

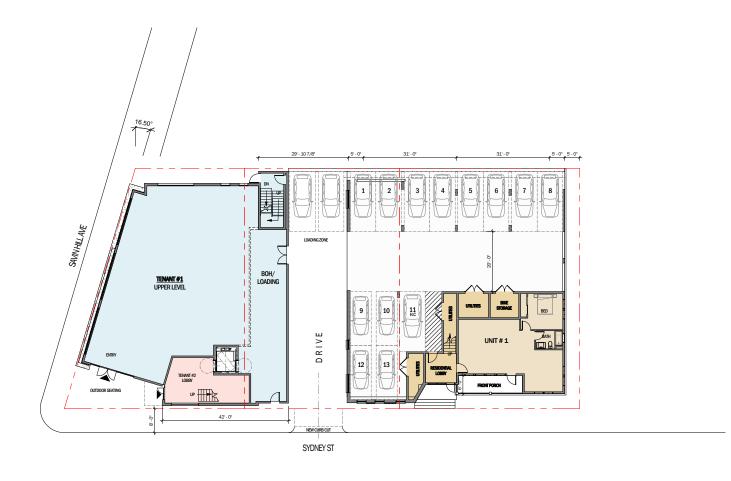




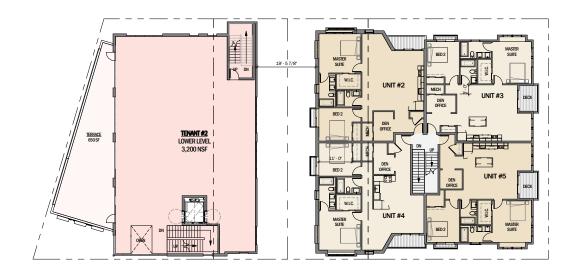
Basement Plan



Ground Level Plan



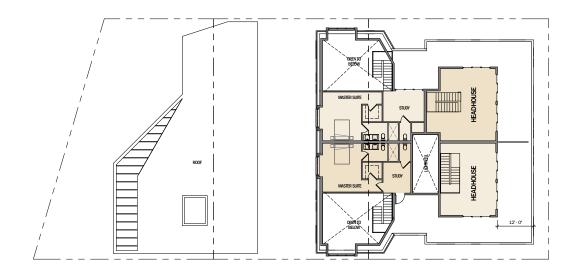
Second Level Plan



Third Level Plan

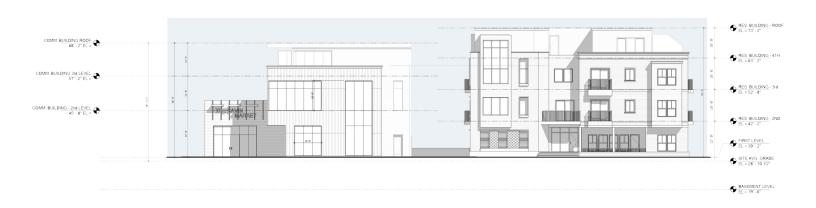


Fourth Level Plan





Savin Hill Avenue Elevation



Sydney Street Elevation



Residential Parking Lot Side Elevation



Cristo Rey Elevation

Savin Hill Avenue Perspective



Corner of Savin Hill Ave & Sydney St, Perspective



Cristo Rey Perspective



Sydney Street Perspective

