

CHINATOWN DRAFT DESIGN GUIDELINES



Planning Department **CITY** of **BOSTON**

November 2024

DESIGN GUIDELINES

These design guidelines provide direction as to how new projects can respectfully enhance Downtown's unique and historic urban fabric, effectively activate the area and revitalize the public realm, and achieve sustainability and resiliency goals.

The guidelines are divided into 5 sections to focus on the following key areas:

- 1. Scale, Massing, & Articulation
- 2. Active Ground Floors & Loading
- 3. Public Realm
- 4. Climate Resilience & Sustainable Development

5. Historic Context

CHINATOWN DRAFT DESIGN GUIDELINES

How to use:

The guidelines are intended for City staff as well as developers, architects, and community members to help shape and evaluate projects in the area. They will be used and enforced when projects undergo the BPDA and BLC design review process, as outlined in this chapter. During this process projects must demonstrate with a context analysis and supportive materials how the project fulfills the five key sections covered in these design guidelines.

SECTIONS 1-4: General design guidelines that apply across all of Downtown. SECTION 5: Additional location specific design principles and historic context to guide projects in each Downtown character area.

Context Analysis:

Demonstrating an understanding of a project's context is key to successfully implementing these design guidelines. Projects should:

- a. Analyze the surrounding built context and public realm, highlighting key historic and cultural assets that the project will impact and enhance.
- b. Examine and refer to existing historic surveys and resources for the site and surrounding buildings, including:
 - Boston Landmarks Commission (BLC) data and resources
 - Massachusetts Cultural Resource Information System (MACRIS) data
 - National Register of Historic Places (NRHP) resources
- c. Create relevant elevations, site and context plans, massing studies, and street views that illustrate the project's relationship to the surrounding context.





Design Guidelines Historic Context | Introduction

This chapter provides historic context and additional locationspecific design principles for each character area. These more place specific guidelines overlap significantly with the general design guidelines that apply across Downtown, and they should be used together in shaping and evaluating projects.

The historic districts, buildings, and public spaces of Downtown can be understood as an accumulation of layers over time. Nearly every style of American architecture and every decade since the 1700s is represented in its architecture. Taken as whole, Downtown Boston is a district rich in history. At the same time, each neighborhood displays characteristics that make it distinct. These traits might include block structure, street types, parcel size, building heights, architectural styles, historical eras, or building materials.

While this undoubtedly makes it a treasure, it does not make it a museum; it is a city that is very much alive, each generation adding its layers to the tapestry.

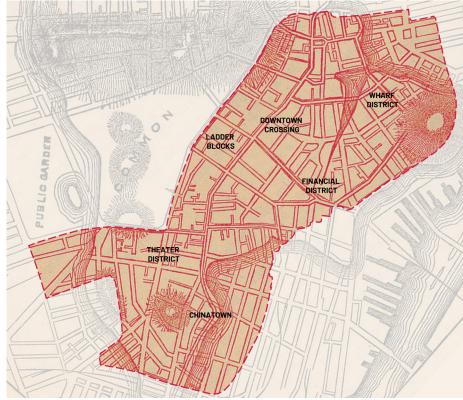
An understanding of this historic context should not be viewed as a ceiling that prevents creative growth but rather as a springboard to thoughtful development, respectful of its context while firmly of its place and time. The desire to protect historic buildings, landmarks, and cultural areas should be regarded not as an impediment but as an intelligent opportunity that can be leveraged to mold a better future.

What is "historic"?

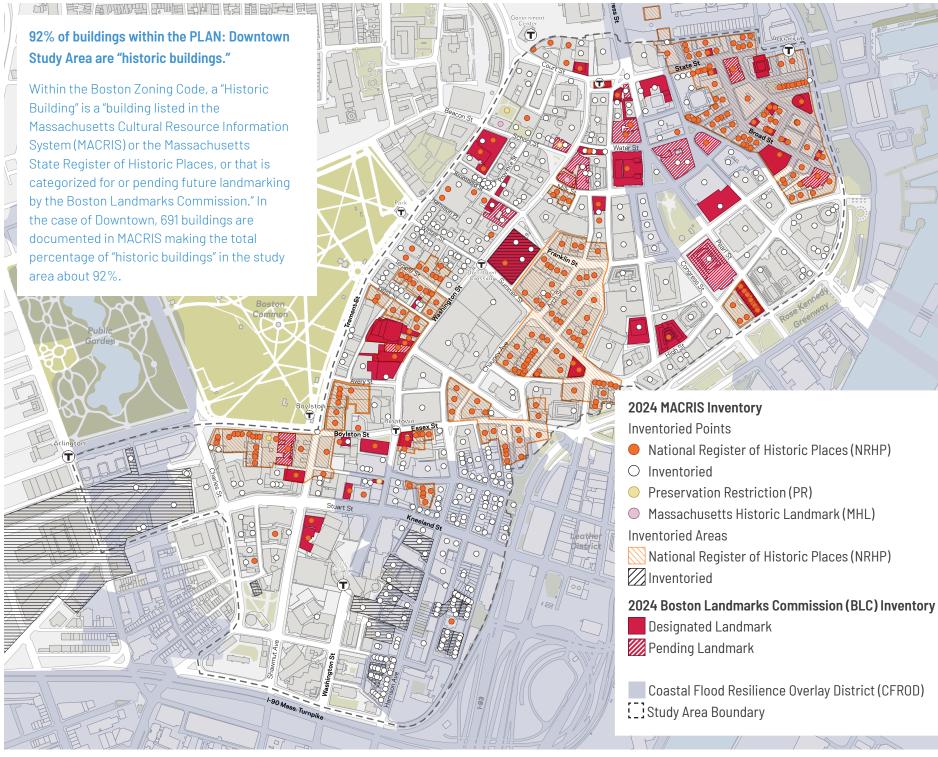
Within the study area, "historic" often refers to formally designated structures and areas, as well as often overlooked older buildings and sites that have architectural, cultural, and historical significance to an era or event. Areas like the Wharf District and the Ladder Blocks have some of Boston's oldest buildings. Alongside

these sites there are also notable collections of modern and post-modern era structures, which, now seventy and thirty years old, respectively, should also be considered historic. In addition to buildings, historic site features such as granite slab sidewalks should be considered in evaluating historic context.

For the most part, the district's historic buildings have been documented; however, work to expand and update surveys are necessary. When evaluating a site's historic significance and conducting site analysis, refer to MACRIS survey information as well as BLC and NRHP resources.



Overlay of PLAN: Downtown study area and Character Areas on historic map of 17th century topography and 19th century streets



PLAN: Downtown DRAFT Design Guidelines


Design Guidelines Historic Context | Chinatown

Proposed projects in Chinatown should enhance the rich historic urban fabric that has served as a social, cultural, and economic hub for generations of immigrants and their families.

Today, Chinatown covers several distinct areas defined by its vibrant mix of uses, building types, street patterns, and layered history. These areas include:

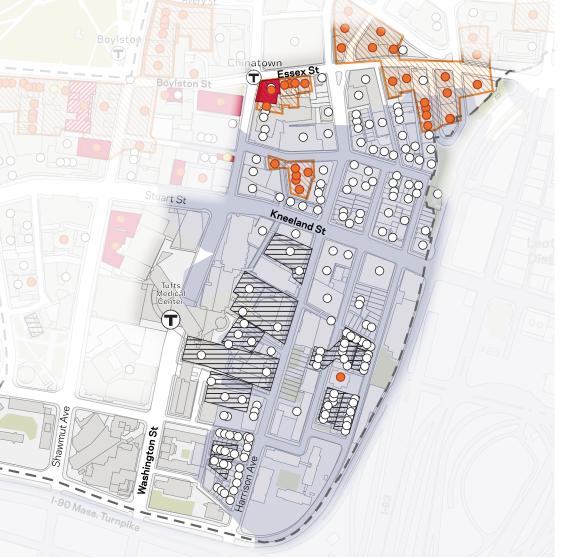
- The dense and active Essex St and Washington St corridors
- The mixed-use Chinatown core centered around Beach St and Harrison Ave
- The clusters of historic rowhouse blocks dating back to Chinatown's beginnings
- The large modernist-era blocks, including residential tower developments south of Kneeland St

Chinatown first emerged in the 1870s in Boston's South Cove area, a section of Boston Harbor filled in to make way for railroads and row houses. Unlike the fanshaped street patterns of Downtown to the north, the South Cove area featured a regular street grid, which remains visible today in the long, narrow blocks south of Essex Street between Harrison Avenue and Albany Street. Over time, some row houses in the area were replaced by larger blocks of garment industry mercantile buildings and light manufacturing structures, especially along Essex Street and Kneeland Street. South of Kneeland, much of the fine-grained, 19th-century fabric was replaced with modernist blocks, including Tufts Medical Center, the Josiah Quincy School, and large-scale residential towers. Today, the built environment of Boston's Chinatown reflects a rich mosaic of building types, materials, scales, storefronts, open spaces, and cultural spaces, underscoring the neighborhood's rich history and the need for thoughtful design guidelines to preserve its unique character while guiding future growth.





PLAN: Downtown DRAFT Design Guidelines



2024 MACRIS Inventory Inventoried Points NRHP Inventoried PR MHL Inventoried Areas NRHP Inventoried

2024 BLC Inventory

Designated Landmark

CFROD CFROD

2

Design Guidelines Historic Context | Chinatown



Find mixed-use growth and adaptive reuse opportunities along Chinatown's Essex Street edge and Harrison Avenue gateway.

Essex Street forms the northern edge and serves as a gateway to the Chinatown neighborhood, particularly where Harrison Ave widens at Essex Street, encompassing Phillips Square. This Essex Street edge presents opportunities for both the reuse of historic mercantile buildings and the redevelopment of several vacant parcels. These efforts can help the transition between larger Downtown blocks to the north and smaller-scale urban fabric of Chinatown's commercial core



historic buildings.



PLAN: Downtown DRAFT Design Guidelines

more gradually, while still encouraging the preservation of these post-industrial buildings. There are several late-nineteenth and early-twentieth-century buildings clustered along Essex Street that offer key opportunities for adaptive reuse. Some of these buildings have already been converted into apartments or new offices and are officially highlighted as part of the Textile National Historic Register District. Additions to buildings and facadectomies, where a building's facade is preserved with a new structure behind or within it, such as that of the Greater Boston Chinese Golden Age Center, provide further opportunities to increase density while preserving historic facades. Redeveloping underutilized parcels along Essex Street can also help fill gaps in the historic urban fabric with contextual stepbacks that mitigate height impact and tie new development to the scale of neighboring





2024 MACRIS Inventory

NRHP

PR MHL

- Inventoried
- NRHP Inventoried

2024 BLC Inventory

Designated

Landmark Pending

Landmark



Design Guidelines Historic Context | Chinatown

Maintain the small scale, rhythm, and vibrancy of facades and storefronts in Chinatown's mixed-use core.


Chinatown's mixed-use core is primarily situated south of Essex Street, and mostly along Beach Street and Harrison Avenue. This area is characterized by its vibrant mix of ground-floor shops and restaurants and highlights the range of building types in Chinatown, from larger mercantile buildings concentrated west of Harrison Ave to smaller row buildings east of Harrison. The brick, mixed-use row buildings, most prominently lining Tyler Street and Hudson Street, feature ground-floor and half-basement commercial spaces that activate the sidewalk and offer a wide range of uses, including restaurants, grocery stores, bakeries, beauty salons, travel services, and community associations. Many of these buildings span multiple parcels, with narrow storefronts, stoops, and entryways that break up the facade. Larger commercial buildings with wider street frontages maintain the dynamic facade rhythm established by smaller buildings and shop spaces through careful facade articulation. New projects should preserve the scale of groundfloor commercial spaces, using signage, fenestration, and facade elements to continue the fine-grained storefront patterns that enrich the area.

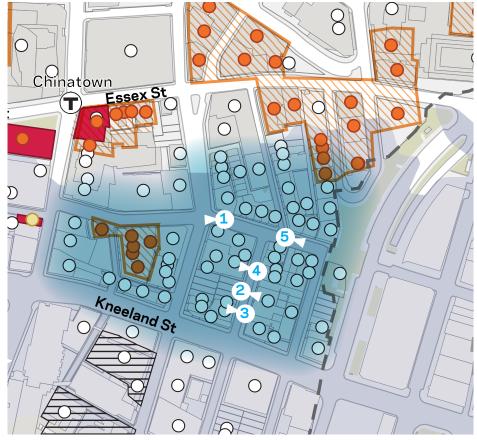






PLAN: Downtown DRAFT Design Guidelines





2024 MACRIS Inventory

NRHP

- ried 🛛 Ir
- NRHP

2024 BLC Inventory

Designated

Landmark

Landmark



- O Inventoried
- PRMHL

Design Guidelines Historic Context | Chinatown

Maintain the scale and character of the clusters of historic rowhouses throughout Chinatown.

Chinatown's rowhouses date back to the late nineteenth and early twentieth century, with many originally tenements for the neighborhood's immigrant workers. Areas with some of the most contiguous rowhouses include blocks south of Kneeland Street along Tyler Street and Harrison Avenue. Located on narrow, small parcels dating back to the area's original street grid, the rowhomes range from four to five stories and, unlike the mixed-use row buildings north of Kneeland, are predominantly residential with small rear yards. Some of the rowhouses along Harrison Avenue and Tyler Street have small commercial ground-floor uses, while other secondary streets like Johnny Court, feature shorter single-family and twofamily rowhomes. Other notable rowhouse areas include blocks within the more mixed-use core, like Oxford Place and a portion of Oxford Street. Any alterations or small additions to historic rowhouses should prioritize maintaining the scale and character of these historic brick structures through their narrow width and built form.



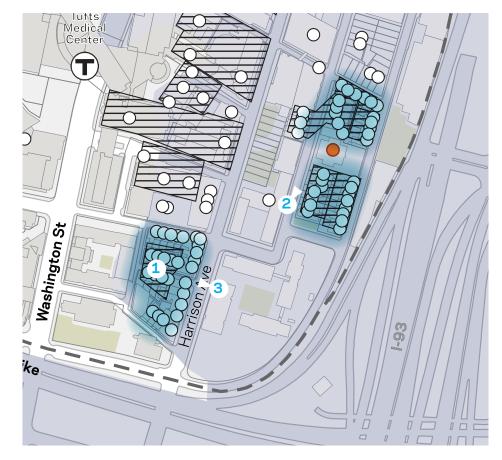






PLAN: Downtown DRAFT Design Guidelines





2024 MACRIS Inventory

NRHPInventoried

PRMHL

ed 🛛 Inventoried

NRHP

2024 BLC Inventory

Designated

Landmark

Landmark



Design Guidelines Historic Context | Chinatown





2023 Hudson Street Stoop installation, Dancing Dragons by artists Katherine Chin & Parke MacDowell

Find opportunities to pair new residential growth with the creation of new community spaces and improved public realm in Chinatown's larger-scale residential area south of Kneeland.

The residential area south of Kneeland Street comprises more recent, largescale housing developments characterized by large parcel sizes and mid- to high-rise buildings, with most having been built over the past 50 years. While developments in this area are predominantly residential, some ground-floor spaces accommodate small-scale commercial and community uses, similar to Chinatown's more mixed-use core. Community-based organizations, such as the Asian Community Development Corporation (ACDC) and the Consolidated Chinese Benevolent Association (CCBA), have initiated and developed several of these properties, and include both affordable and market-rate options. As the area continues to grow, projects should look for opportunities to expand the public realm and introduce community open spaces alongside any large-scale development, like One Greenway Park. Ground floors should continue to host small-scale community and commercial spaces, especially along Harrison Avenue, Washington Street, Tremont Street, and Shawmut Avenue. Large blocks should also be broken up with ground floor amenity and green spaces for residents and the community.

Work with artists, Chinatown organizations, and the community to identify opportunities to include public art and integrate features in site and building design that highlight the history and culture of Chinatown.

to visibility.

Notable examples of public art and expression in Chinatown today include the "Where We Belong" mural by Ponnapa Prakkamakul at Oxford and Essex Street, and the "Tied Together by a Thousand Threads" mural by Shaina Lu on the facade of 15-25 Harrison Avenue. Murals along Tyler Street also showcase how local murals can activate storefronts and blank facades.

From small-scale additions to large-scale developments, projects in Chinatown should explore opportunities to feature art and cultural spaces that reflect the history of the area and the existing community. Art, murals, and local artifacts should be incorporated into projects as key public features, located with attention

Spaces for community and cultural expression should expand into open spaces whenever possible, especially on larger sites such as those south of Kneeland Street. The Hudson Street Stoop project is also a good example of a rotating public art initiative by ACDC working with Chinatown residents and local artists to create an inclusive interactive installation on One Greenway Park.



'Tied Together by a Thousand Threads" mural by Shaina Lu

Design Guidelines Historic Context | Chinatown

Design recommendations for Chinatown

- a. Find mixed-use growth and adaptive reuse opportunities in the northern portion of Chinatown, along Essex Street and parts of Harrison Avenue
- b. Maintain the rhythm, scale, and vibrancy of facades and storefronts in Chinatown's mixed-use core.
- c. Maintain the scale and character of the clusters of historic rowhouses throughout Chinatown.
- Find opportunities for new residential growth paired with new community spaces and improved public realm, especially in the large blocks of Chinatown's residential area south of Kneeland.
- e. Work with artists, Chinatown organizations, and the community to identify opportunities to include public art and integrate features in site and building design that highlight the history and culture of Chinatown.
- f. Sites within the Coastal Flood Resilience Zoning Overlay District must follow the City's climate resilience policies, requirements, and Coastal Flood Resilience Design Guidelines.

"Where We Belong" mural in Chinatown by Ponnapa Prakkamakul at Oxford St. and Essex St.

